# SNHPC's Bicycle/Pedestrian Counting Program

Madeleine Dilonno Assistant Planner, SNHPC

## How we Count Pedestrians

### Counter

- PYRO-Box counts all pedestrians (cyclists, walkers, runners etc.)
- Uses infrared technology and a highprecision lens to detect people by their body temperature
- Can detect two or more people walking together
- Detects the direction in which people are walking or riding
- Works in all weather conditions











Trinity High School, Manchester 2018



Bedford High School 2018



Hands Across the Merrimack Bridge 2019

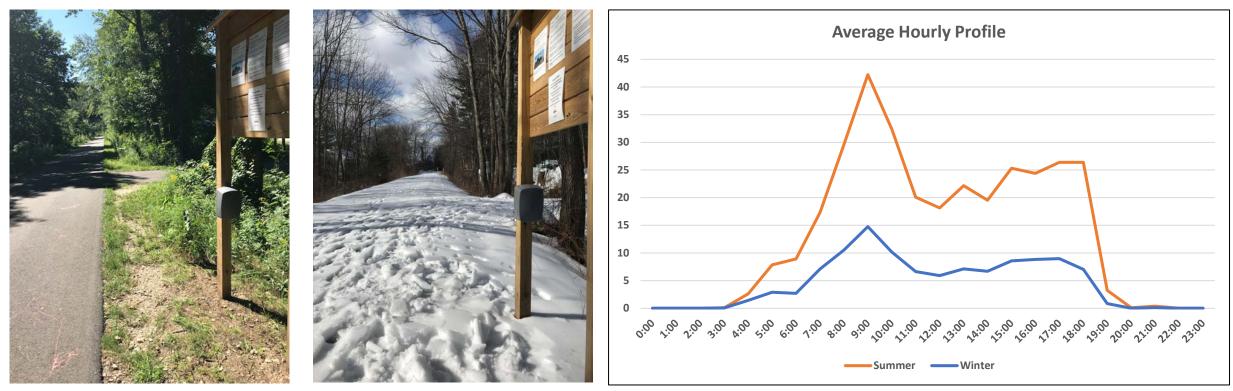
### Why Count Pedestrians & Bicyclists?

- Justify investments in bike/ped infrastructure
- Plan future bike/ped infrastructure

## Why Count Pedestrians & Bicyclists?

Capture Seasonal Trends

Londonderry Rail Trail



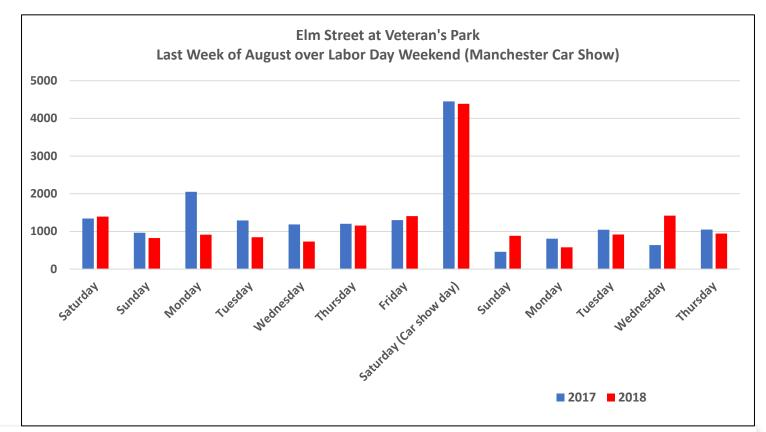
August 2018 Daily Average: 327

February 2019 Daily Average: 43



Elm St. at Veteran's Park 2017, 2018, 2019





#### **Downtown Management**

- Assess the success of placemaking projects
- Gauge attractiveness of downtown area
- Capture the growth in event attendance







New Boston Rail Trail June 2019

Hooksett Riverwalk Trail October 2019

Goffstown Rail Trail December 2019

Why Count Pedestrians & Bicyclists?

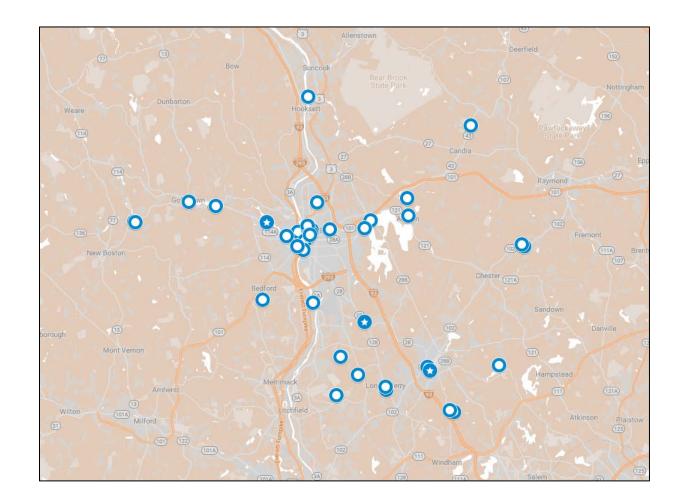
### **Trail Management**

- How many people are using the trail each day?
- Capture seasonal usage
- Justify investments in trail projects and maintenance
- Promote trail networks

### 2019 Count Summary

Auburn: Rockingham Rail Trail (2)
Bedford: Heritage Trail
Chester: Wason Pond (2)
Derry Rail Trail (2)
Derry: Rockingham Rail Trail
Goffstown Rail Trail (2)
Hooksett Riverwalk Trail
Londonderry Rail Trail
Londonderry: Kent Allen Forest (2)
Londonderry: Musquash Conservation Area (3)
Manchester: Elm St. at Veteran's Park
Manchester: Elm St. City Hall
Manchester: Piscataquog Rail Trail (2)
Manchester: Rockingham Rail Trail
New Boston Rail Trail (2)
Windham Pail Trail (2)

Windham Rail Trail (2)



### Looking Forward: 2020 Season Underway!

- Sidewalks and downtown settings
- Trail gaps
- Town requests
- Interactive map

